

Stanislaus County Agricultural Advisory Board March 2, 2020

Chris White, Executive Director SJRECWA











RESERVOIR

Water for the Economy
Water for the Environment
Storage for the Future

California & the Central Valley's Agriculture

- More than 250 crops grown in the Central Valley with an estimated value of \$17B per year
- Using fewer than 1% of U.S. farmland, the Central Valley supplies 8% of U.S. agricultural output (by value), California accounts for 2/3 of the Nation's fruit and nut production and 1/3 of the Nation's vegetable production.
- Over 400 crops are grown in California. The predominate crop types are cereal grains, hay, cotton, tomatoes, vegetables, citrus, tree fruits, nuts, table grapes, and wine grapes.



The Project Partners: Del Puerto Water District/San Joaquin River Exchange Contractors Water Authority

Combined Agricultural Acreage Serviced: 295,000 acres

Project Partners' supplies all originate from the Federal Central Valley Project (CVP) and are delivered from the Delta-Mendota Canal (DMC)

Need for Storage:


* DPWD has limited access to Storage in San Luis Reservoir under its USBR Water Service Contract

* SJRECWA has no Contractual Rights to storage in SLR

Project Purpose and Features







Project Benefits

- Water
 - Agriculture
 - Groundwater Management
- Environment
 - Wildlife Refuges
- Public Safety
 - Flood Protection
- Regional Economy
- Flexibility to Adapt to Future Changes





Del Puerto Canyon Reservoir

- Locally owned and controlled by public water agencies
- 82,000 acre-feet of storage
- 260-foot dam and three saddle dams
- Filled from Delta-Mendota Canal (DMC)
- Supplies water to farmers and wildlife refuges served by the Central Valley Project via DMC

Proposed Reservoir Operations

- Reservoir fill:
 - From scheduled CVP deliveries, or
 - Conserved or developed water for transfer
- Reservoir draws:
 - Meet irrigation demands / Dry year reliability
 - Transfers to other CVP contractors/refuges
- Operations within Coordinated Operating Agreement
 - No impacts to CVP or State Project Operations





Comments at City Council Meeting



Flooding and Dam Safety



Canyon Resources



Construction Impacts



Alternatives



Consistency with Current Plans





Addressing Community Concerns

All comments on the Draft EIR will be addressed in the Final EIR

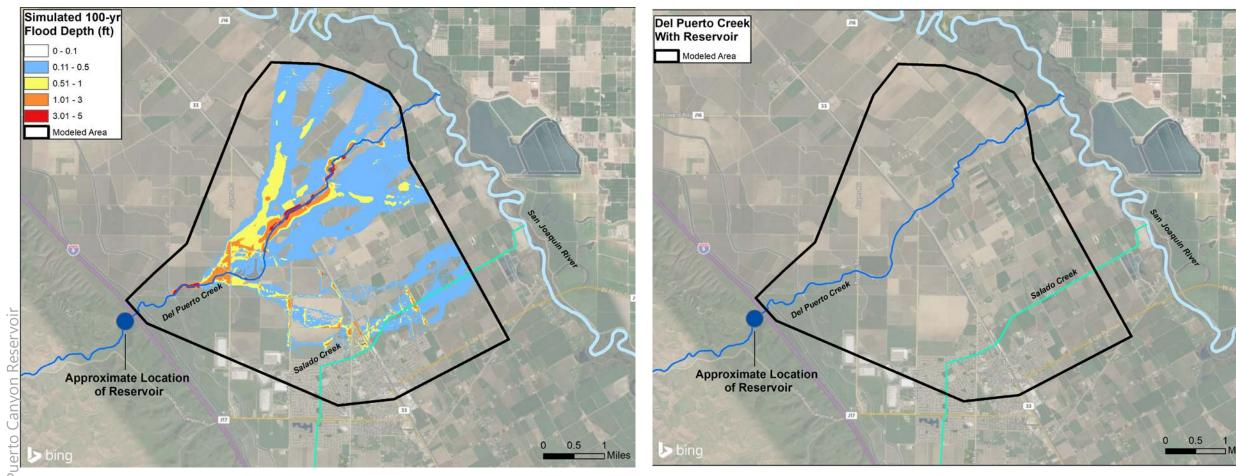
Continuing to provide information to address community concerns

- City Council tonight
- Community meetings (next one March 25)
- Project information: fact sheets, website, local media, and other avenues

The Project Prevents 100-Yr Flood Events

PRE-PROJECT

POST-PROJECT



Current Schedule

Probable start of construction is in 2021/2022

Dam Operations Studies

Preliminary Dam Design

Pre-Design of Conveyance Facilities

Dam "Feasibility Study"

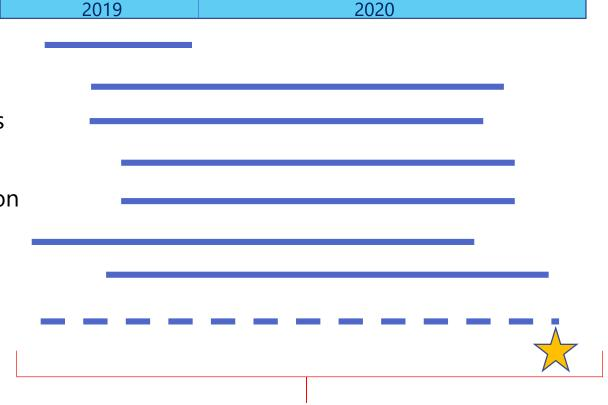
Utility/Road Relocation Coordination

CEQA/NEPA Compliance

Permitting

Funding

Feasibility Determination





WIIN Act Funding

- Federal participation in a State-led storage project up to 25% of the total cost where at least a proportional share of the project benefits are Federal benefits
- Governor must request participation of the Secretary of the Interior.
- Project has been given a consistency finding with the Goals and Guidelines of Prop 1 from the California Water Commission.
- State or local sponsor determines, and the Secretary concurs, that the project is technically and financially feasible, sufficient non-Federal funding is available, and the project sponsors are financially solvent
- Del Puerto Canyon Reservoir Project has been awarded \$1.5 Million from the Federal WIIN Act for the feasibility study.
- Project is named in Congressman Harder's HR-2473 S.A.V.E. Water Resources Act



Permitting & Environmental

- CEQA/NEPA Compliance
 - Complete California Environmental Impact Report
 - Federal Environmental Impact Statement
- Agency Consultation and Compliance
 - State Historic Preservation Office
 - CA Fish & Wildlife
 - US Fish & Wildlife
 - United States Army Corps of Engineers
 - State and Regional Water Quality Control Boards
 - United States Bureau of Reclamation
 - California Division of Dam Safety



Permitting & Environmental

- Environmental Impact Report (EIR) Evaluations
 - Aesthetics, Agriculture & Forestry Resources, Air Quality,
 - Biological Resources Terrestrial & Fisheries,
 - Cultural Resources, Energy Resources, Geology & Soils,
 - Greenhouse Gas Emissions, Hazards and Hazardous Materials,
 - Hydrology & Water Quality, Land Use & Recreation,
 - Traffic & Transportation, Tribal Cultural Resources, Utilities
 - and Service Systems, Environmental Justice, and Indian
 - Trust Assets
- Public Comment Period Closed on January 27, 2020.
 - Project team working of response to comments



10% 60% 90% Final Design & Concept 30% Design Design Design Design Construction Geotechnical Technical Technical • Final DSOD Technical •5% Design **Analysis** review by Review by review by Review Program Feasibility DSOD review Program Approval for Program Manager of field Study Manager Manager construction Independent investigations • DSOD Draft and • DSOD Technical Review of Final EIR Review Review Review by Design **USBR** Criteria DSOD Review Independent Technical Review by **USBR** CA Division of Safety of Dams (DSOD) Independent Design & Review

Key Features

- Mitigation Commitments for Design Safety in Final EIR
- Continuous DSOD Review
- Independent Analyses by DSOD



Monitoring &

Maintenance

Prepared by

Design

Engineer

Approved

by DSOD

CALIFORNIA DEPARTMENT OF WATER RESOURCES
DIVISION OF SAFETY OF DAMS

Preliminary Design Approach

- DWR Division of Safety of Dams
 - Mandated Design Standards
 - Seismic analysis
 - Inundation analysis
 - Spillway capacity analysis
 - Structural design review
- Stanislaus County Department of Public Works
 - Del Puerto Canyon Road relocation
- City of Patterson
 - Zacharias Road / Industrial Business Park Expansion



Other Challenges

- Relocation of Major Utilities
 - Power transmission
 - Gas & petroleum transmission
 - Communications
- Coordination with Multiple Agencies
 - Local
 - County
 - State
 - Federal







Questions?